

UNIVERSITY OF CAMBRIDGE INTERNATIONAL EXAMINATIONS General Certificate of Education Advanced Subsidiary Level and Advanced Level

GEOGRAPHY

Paper 1 Core Geography INSERT

9696/13 May/June 2013

3 hours

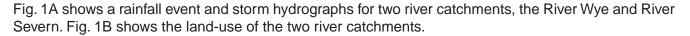
READ THESE INSTRUCTIONS FIRST

This Insert contains all the Figures and the Table referred to in the questions.

This document consists of 7 printed pages and 1 blank page.







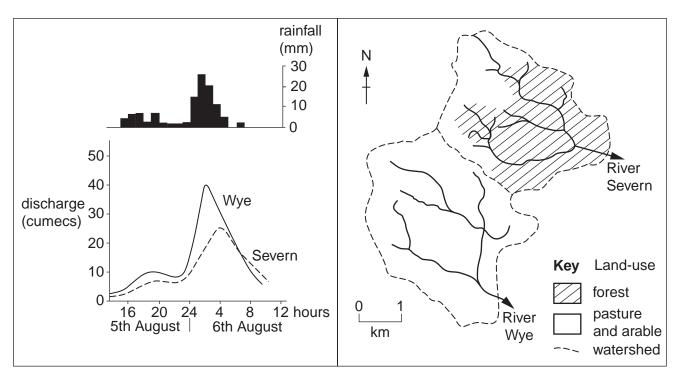
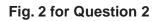
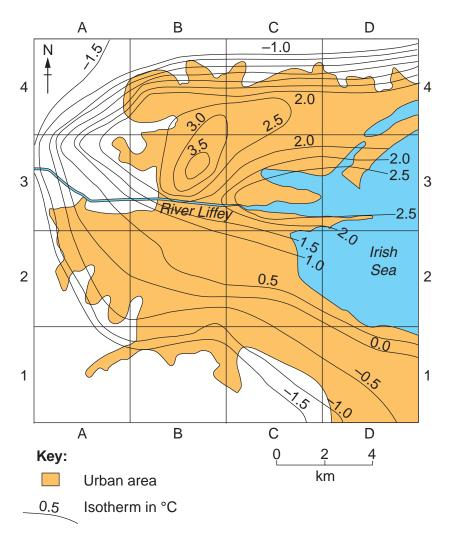


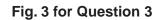
Fig. 1A

Fig. 1B

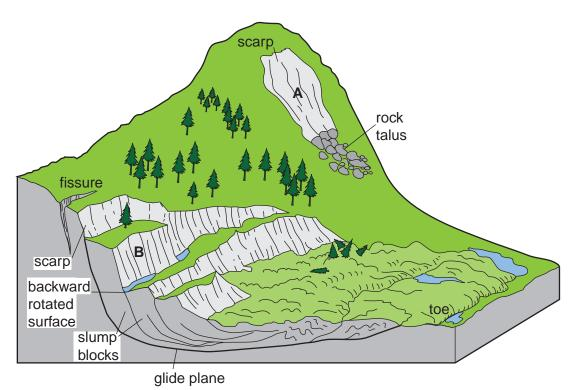


Isotherms for Dublin, an urban area in Ireland, on a day in November at 10.00pm (22.00 hours)





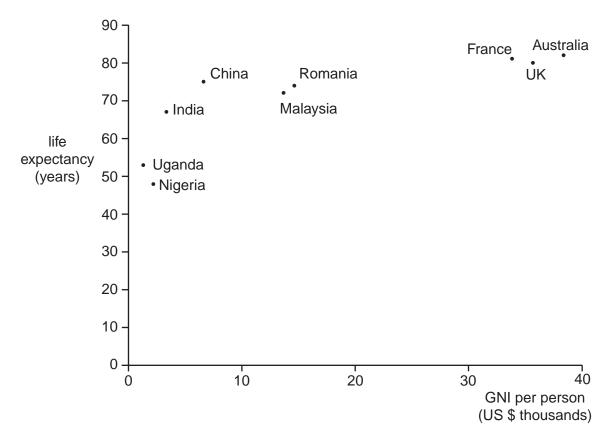
Some features of mass movement



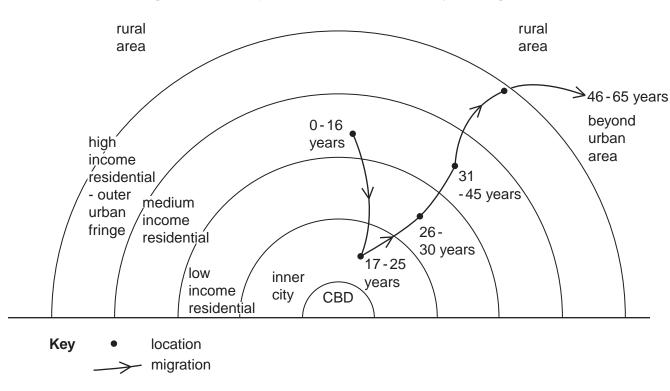
5

Fig. 4 for Question 4







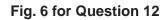


Changes in where a person lived in a MEDC city as he got older

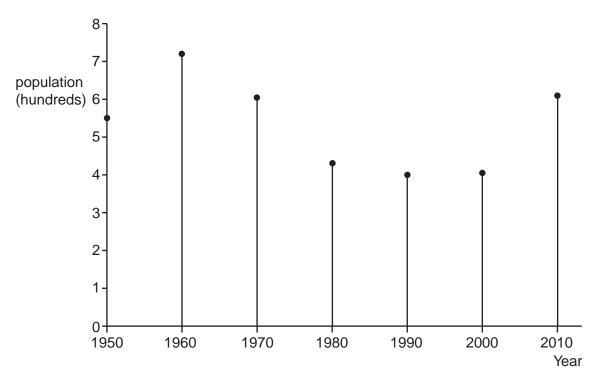
Table 1 for Question 6

Service provision in a shanty town (favela) area of São Paulo, Brazil, an NIC, in 2000 and 2010

	2000	2010
households with:	%	%
electricity	32	80
piped water	71	75
main sewers (sanitation)	11	51



Population change in a village in a rural area in a LEDC 1950–2010



BLANK PAGE

Permission to reproduce items where third-party owned material protected by copyright is included has been sought and cleared where possible. Every reasonable effort has been made by the publisher (UCLES) to trace copyright holders, but if any items requiring clearance have unwittingly been included, the publisher will be pleased to make amends at the earliest possible opportunity.

University of Cambridge International Examinations is part of the Cambridge Assessment Group. Cambridge Assessment is the brand name of University of Cambridge Local Examinations Syndicate (UCLES), which is itself a department of the University of Cambridge.